




River Recreation Flow and Access Study

Study Status & Plans for 2014/2015

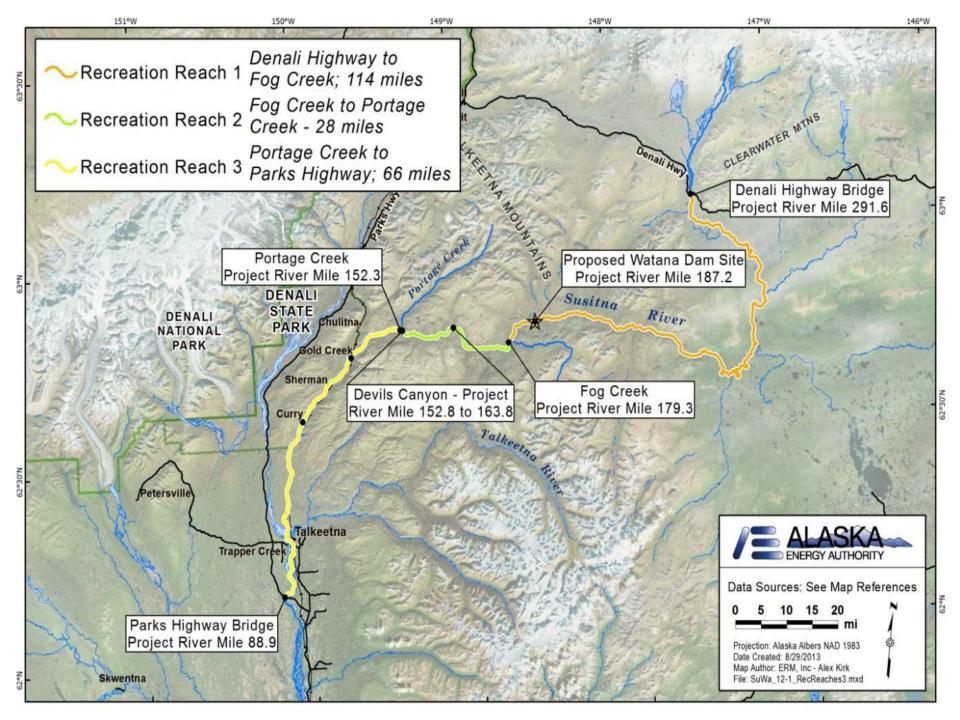


River Recreation Flow and Access Study Status Update



- Progress to date
- Variances
- Next steps





Progress to Date

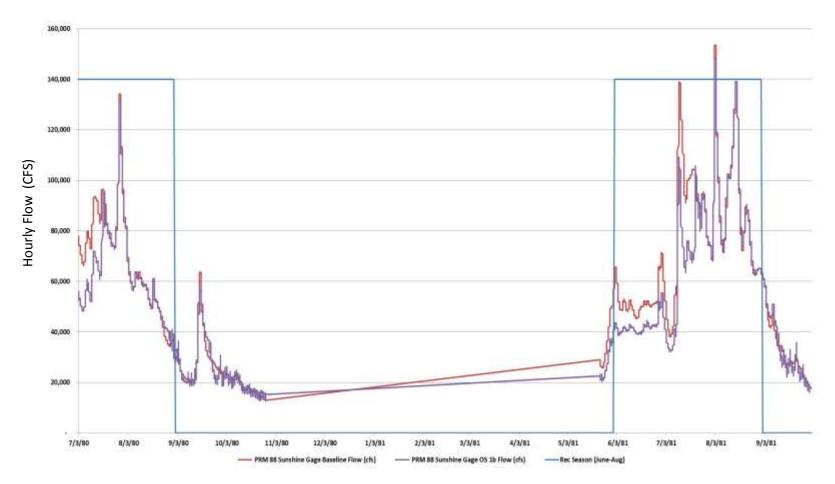
- Analysis of 2013 internet survey and executive interview data
- Field verification of river recreation opportunities & activities in the three Susitna River project reaches and tributaries
- Coordination with ice processes, fish resources, hydrology, and geomorphology study efforts
- Analysis of the Open Water HEC-RAS Flow Routing Model to determine downstream extent of the study area





HEC-RAS Open-water Flow Routing Model –V2 (DRAFT)

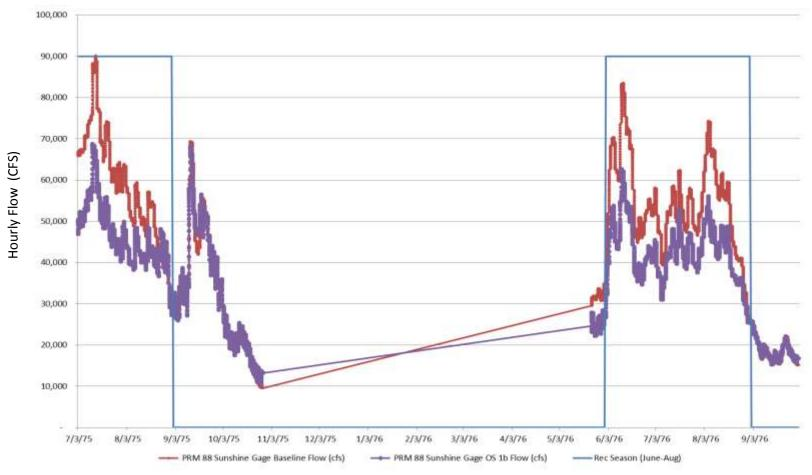
Susitna River at Sunshine Gage (PRM 88) Wet Year (1981)





HEC-RAS Open-water Flow Routing Model –V2 (DRAFT)

Susitna River at Sunshine Gage (PRM 88) Dry Year (1976)





Variances

- No first year study variances in methods for the river recreation surveys
- No first year study variance in methods for the river ice-dependent recreation surveys
- Data gaps will be addressed in the second study year
- Focus group sessions planned for Winter of 2015





Plans for 2014/2015

- Completion of the 1-year river recreation survey
- Completion of the 1-year executive interview effort
- Analysis of 2013 & 2014 internet survey and executive interview data
- Continued interdisciplinary coordination
- River Recreation Focus Group Meeting(s) in Anchorage (Winter 2015)

