

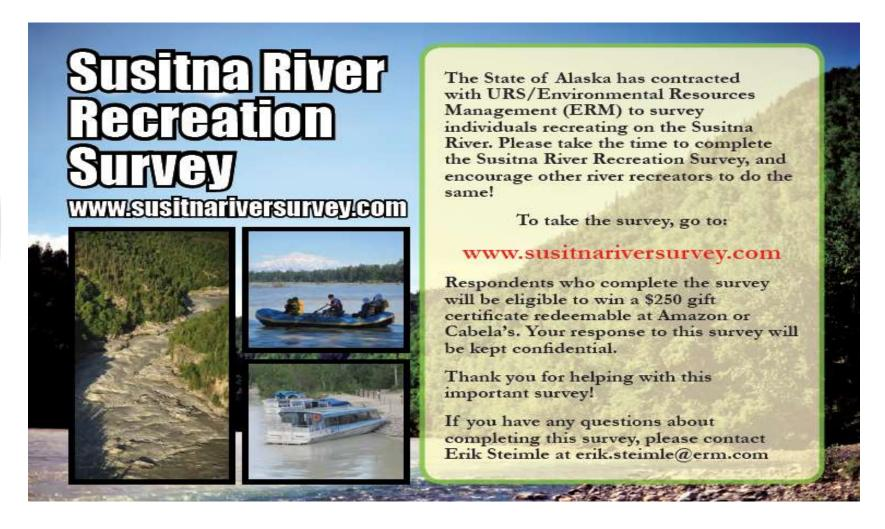


River Recreation Flow and Access Study

Q4 2013 Progress Report Q4 Technical Working Group Meeting

November 7, 2013





- Joined a number of outdoor forum listserves and posted an announcement of the internet survey
- Approximately 1500 cards distributed to individuals and businesses



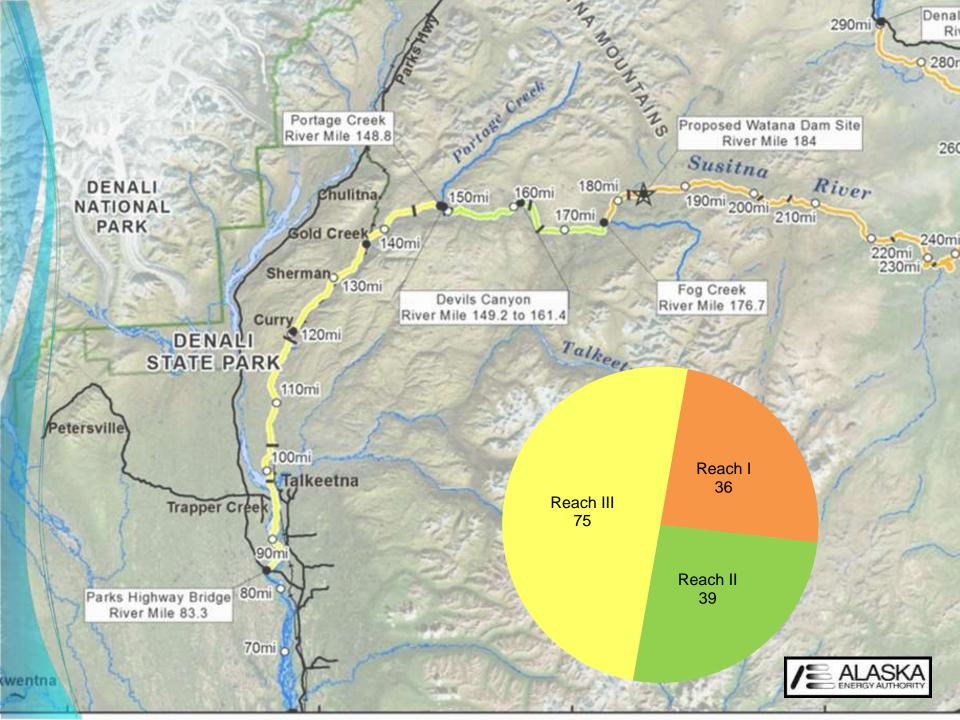
Q4 Update September – October 2013

Susitna River Recreation Internet Survey

- 88 surveys completed by the Oct 4th data download for analysis
- Additional 111 surveys partially completed
- Received entries for trips dating back to 1970's

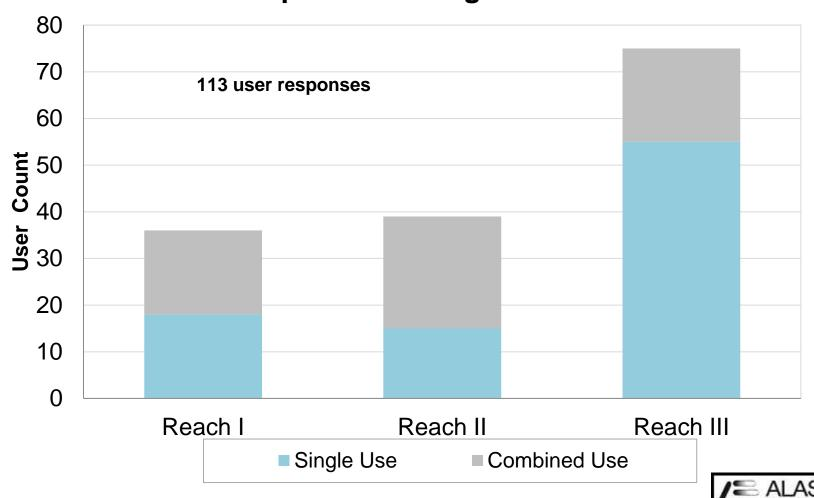






Spatial Distribution of River Recreators in Reaches 1, 2, & 3

Responses through Oct 4



Q4 Update Sept – Oct 2013

- Sept 12 16, 2013 field investigation of fall use and activities in Reaches I, II, and III.
- Photo and video documentation of rapids in Devils Canyon during September Flow regime
- Interdisciplinary coordination with ice processes, fish resources, hydrology, and geomorphology study efforts

- Posted river recreation survey url on various outdoor forums
- Analyzing River Recreation Internet survey data (downloaded data Oct. 4th)
- Conducting river recreation executive interviews with summer and fall users including WW boaters in Devils Canyon





Remaining Q4 Tasks 2013

- Continued coordination with ice processes, fish resources, hydrology, and geomorphology study efforts
- Completion of summer use executive interviews
- Completion of Devils Canyon executive interviews
- Coordinate River Recreation Focus Group Meeting(s) in Anchorage for Q1 2014



River Recreation Flow and Access Study Plan

No variances from approved study plan

