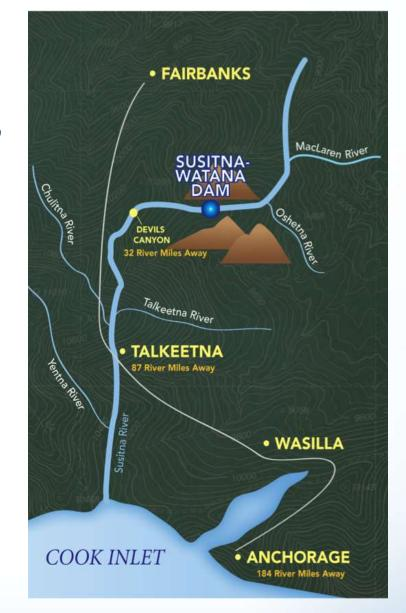
Overview of 2012 Technical Memorandums and Q1/Q2 2013 Study Update

(RSP Section 6.5, 6.6)

Technical Workgroup Meeting March 28, 2013 (April 5, 2013)

Prepared by: Tetra Tech

Prepared for: Alaska Energy Authority





Meeting Outline

- FERC Study Determination
- Progress updates on 2013 studies
- Present AEA 2012 study results (Technical Memorandums)

FERC Study Determination

SuWa RSP 2013 Section 6.5

 FERC's study plan determination is scheduled to be completed by April 1, 2013

SuWa RSP 2013 Section 6.6

 FERC's study plan determination is scheduled to be completed by April 1, 2013

2012 Study Reporting Update: Posted and Presented 2012 Study Reports

- 2012 Technical Memorandum: Stream Flow Assessment
 - Filed with FERC: March 1, 2013
 - Posted to AEA website: March 1, 2013
 - Presented at TWG meeting 2/14/2013
- 2012 Technical Memorandum: Initial Geomorphic Reach Delineation and Characterization, Middle and Lower Susitna River Segments
 - Filed with FERC: March 1, 2013
 - Posted to AEA website: March 1, 2013
 - Presented at TWG meeting 9/14/2012

SUSITNA-WATANA HYDRO Clean, reliable energy for the next 100 years.


2012 Study Reporting Update: Presented at Today's Meeting

- 2012 Technical Memorandum: Development of Sediment Transport Relationships and an Initial Sediment Balance for the Middle and Lower Susitna River Segments
 - Filed with FERC: March 1, 2013
 - Posted to AEA website: March 1, 2013
- 2012 Technical Memorandum: Reconnaissance Level Assessment of Potential Channel Change in the Lower Susitna River Segment
 - Filed with FERC: March 1, 2013
 - Posted to AEA website: March 1, 2013



2012 Study Reporting Update: Presented at Today's Meeting

- 2012 Technical Memorandum: Mapping of Aquatic Macrohabitat Types at Selected Sites in the Middle and Lower Susitna River Segments from 1980s and 2012 Aerials
 - Filed with FERC: March 2013
 - Posted to AEA website: March 2013
- 2012 Technical Memorandum: Mapping of Geomorphic Features within the Middle and Lower Susitna River Segments from 1980s and 2012 Aerials
 - Filed with FERC: March 2013
 - Posted to AEA website: March 2013



2012 Study Reporting Update: Presented at Today's Meeting

- 2012 Technical Memorandum: Synthesis of the 1980s Lower Susitna River Segment Aquatic Habitat Information
 - Filed with FERC: March 2013
 - Posted to AEA website: March 2013

Geomorphology Study Q1 2013 Activities (RSP 6.5)

- Complete 2012 Study efforts
 - Geomorphic reach delineation and classification
 - Habitat & geomorphic feature mapping 1980s/2012
 - Assess habitat and channel change 1980s to 2012
 - Complete stream flow assessment
 - Complete initial sediment balance
 - Complete recon-level assessment of potential change
 - Finalize Technical Memorandums 7 TMs

SUSITNA-WATANA HYDRO Clean, reliable energy for the next 100 years.

Geomorphology Study Q2 2013 Activities (RSP 6.5)

- Review USGS 2012 sediment transport data
- Continue paleo geomorphic feature mapping
- Identify potential 1950s aerials
- Plan 2013 field activities
- Field Reconnaissance



Geomorphology Study Q2 2013 Activities (RSP 6.5)

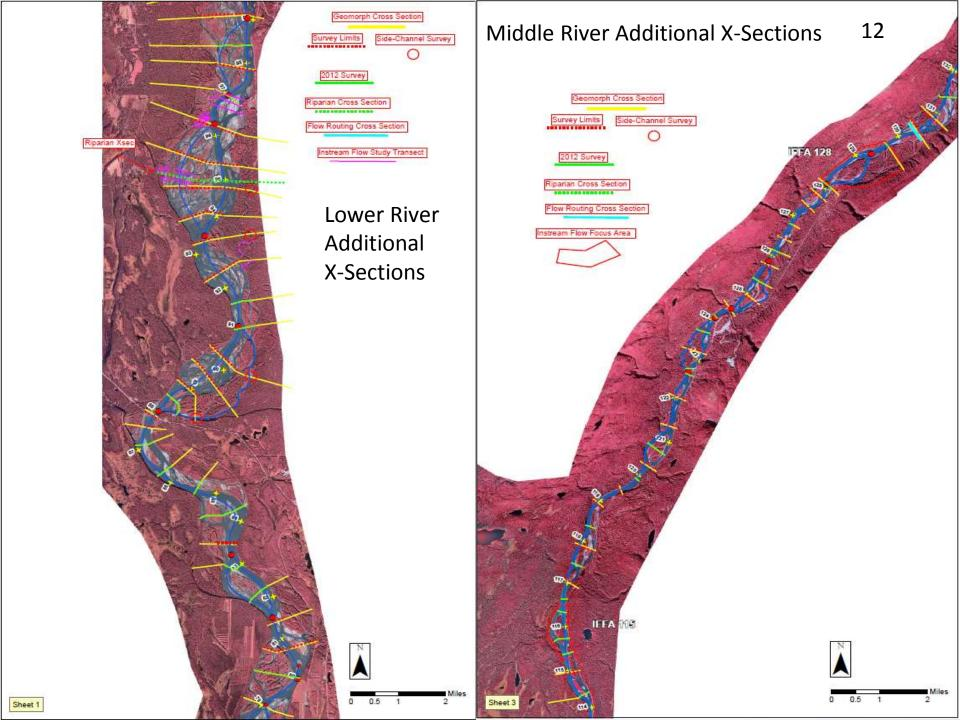
- Coordinate acquisition of remaining aerials
- Initiate aerial analysis of LWD
- Complete 100 percent of Middle River aquatic macrohabitat mapping
- Coordination and screening of tributaries
 Middle River and reservoir inundation zone
- Screening of road/transmission line crossings



Fluvial Geomorphology Modeling Study Q1 2013 Activities (RSP 6.6)

- Test through ice bed material sampling
- Identify Lower River tributaries for 2013 study (Caswell, Trapper, Birch, Sheep, and Deshka)
- Identify additional Middle River and Lower River 1-D model cross sections





Fluvial Geomorphology Modeling Study Q2 2013 Activities (RSP 6.6)

- Finalize selection of bed evolution model (TM 4/30/13)
- Finalize 2013 cross section locations
- Finalize LiDAR verification/acquisition planning
- Memo on through ice bed material sampling
- Prepare for field studies





Fluvial Geomorphology Modeling Study Q2 2013 Activities (RSP 6.6)

- Screen tributary deltas Middle River
- Field reconnaissance
- Early season field activities
 - Bed material sampling
 - Site assessments
 - Geomorphic feature mapping
 - On site coordination with F&A and Riparian IFS



END